

## Planning Committee

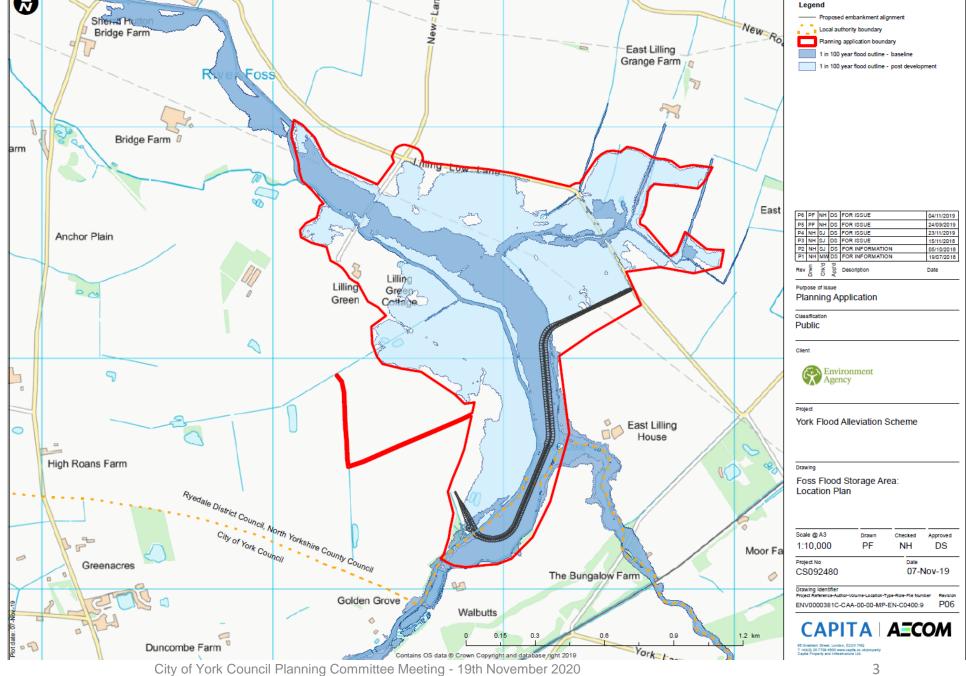
To be held remotely on 19th November 2020 at 4:30pm

# 19/02463/FULM - Foss Upstream Storage Area, Brecks Lane, Strensall, York.

Formation of flood storage area consisting of construction of earth embankment with spillway, excavation of two temporary and two permanent borrow pits, erection of river flow control structure, re-profiling of sections of the River Foss, realignment of short section of Black Dike, raising of section of Ings Lane, carriageway edge protection to part of Lilling Low Lane and associated new and improved access arrangements, drainage, accommodation works, landscaping and biodiversity mitigation (cross boundary application with Ryedale)

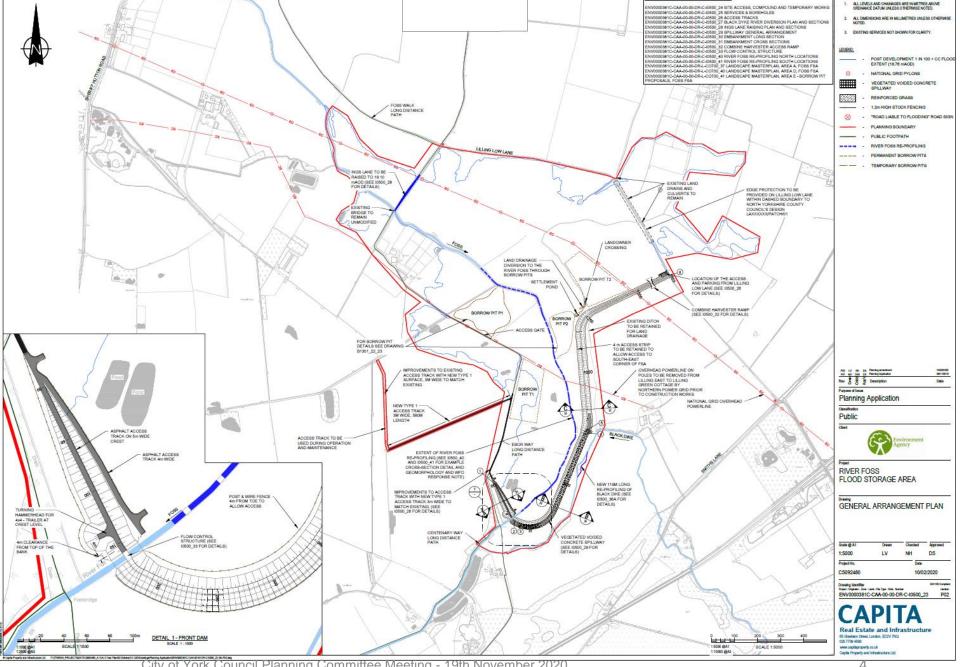


#### Site Location Plan



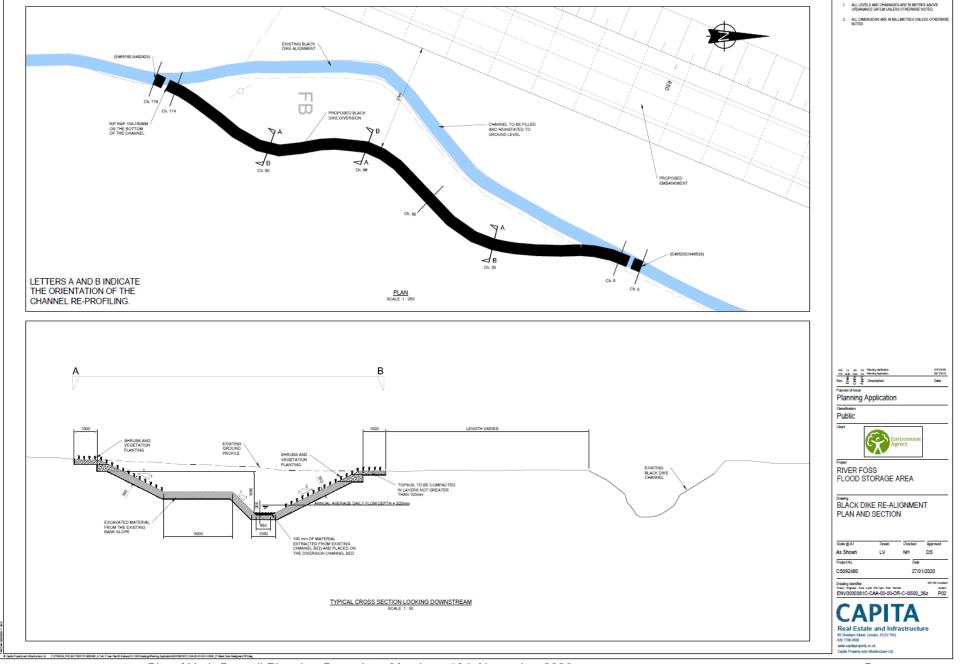


#### **General Arrangement** Plan



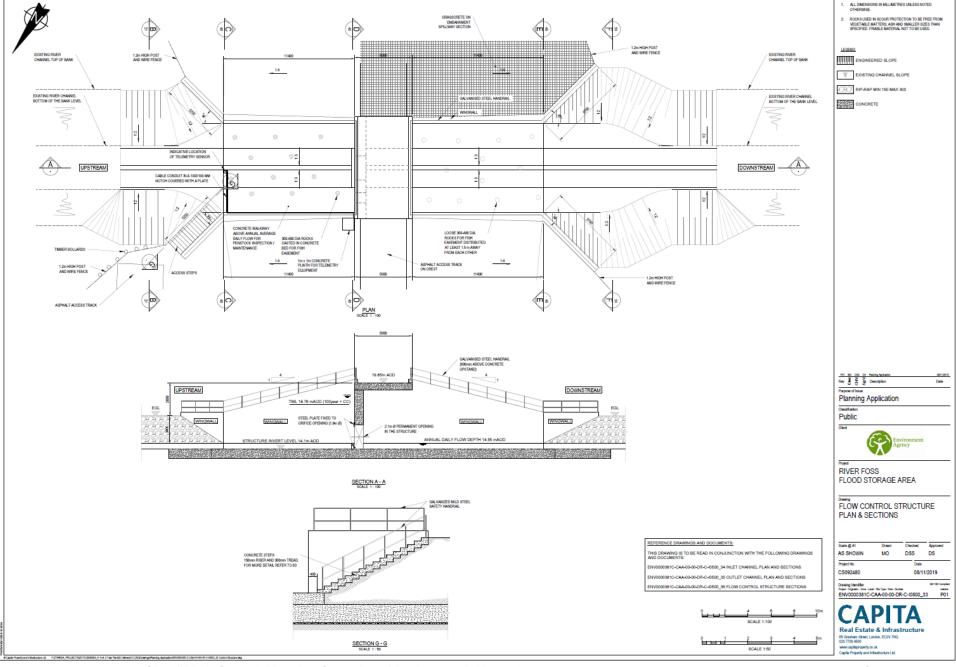


#### Black Dike Realignment Plan and Section



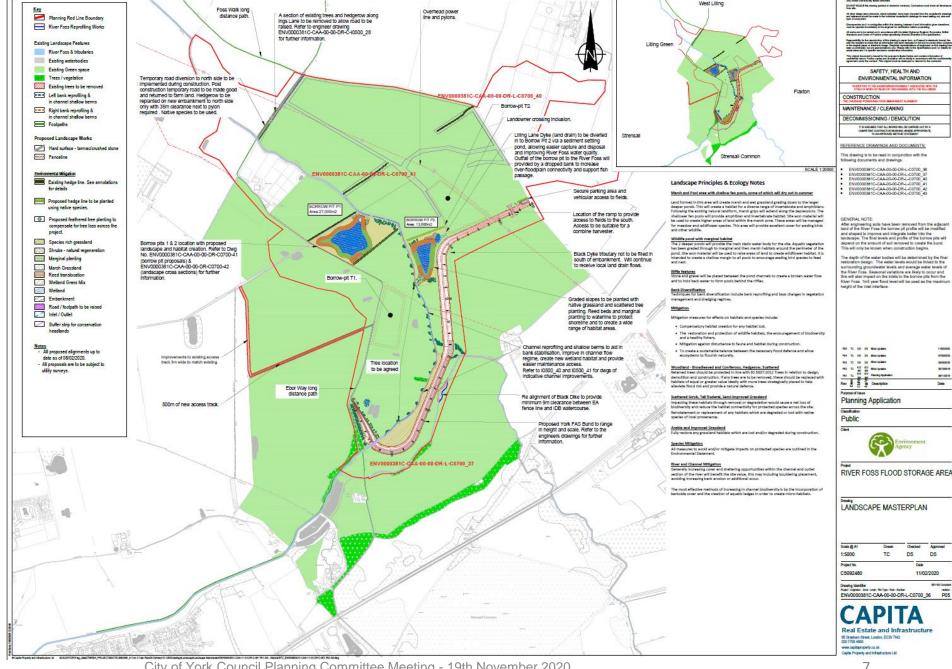


### Flow Control Structure Plan





#### Landscape Master Plan

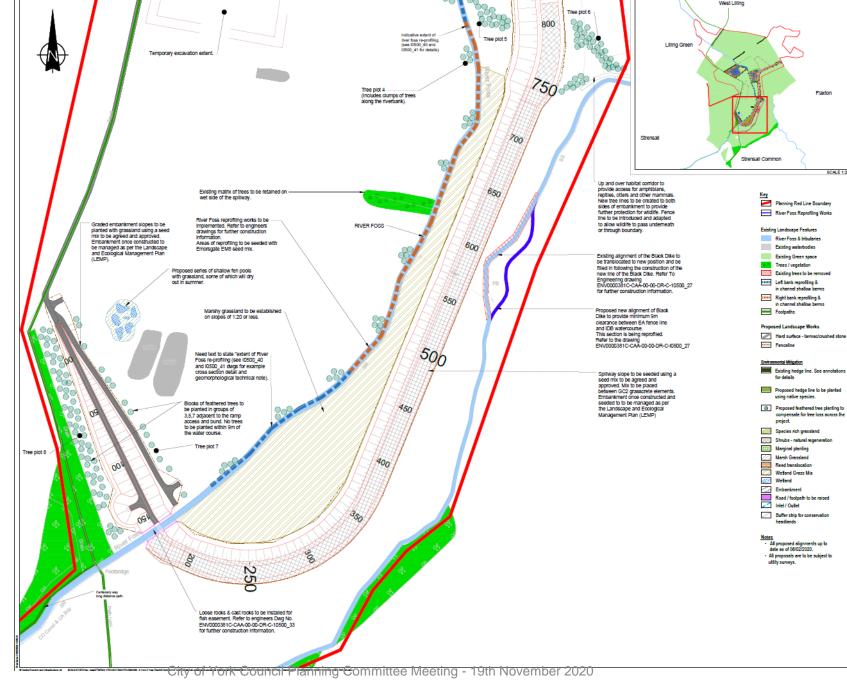




D5

ENVIRONMENTAL INFORMATION

#### Landscape Plan Area A



This descripts copylight and recording Copile Final Balain & Infrastructure, and is for one on this only offers continuously dated offerwise.

SAFETY, HEALTH AND ENVIRONMENTAL INFORMATION

EFERENCE DRAWINGS AND DOCUMENTS This drawing is to be read in conjunction with the following documents and drawings: ENV0000381C-CAA-00-00-DR-L-C0700 36 ENV0000381C-CAA-00-00-DR-L-C0700\_37 ENV0000381C-CAA-00-00-DR-L-C0700\_40 ENV0000381C-CAA-00-00-DR-L-C0700\_4:

After engineering soils have been removed from the adjacent land of the River Foss the borrow oil profile would be modified

The water levels would be linked to the surrounding The water levels would be linked to the surrounding groundwater levels and average water levels of the River Foss. Seasonal evaletions are likely occur and this will also have impact on the intels to Borrow pits from the River Foss. Info year food level will be used as the maximum height of the intel interface.

CONSTRUCTION MAINTENANCE / CLEANING DECOMMISSIONING / DEMOLITION

GENERAL NOTE:

PES TO DR DR Movimente

PM 10 09 09 Morander

Planning Application

LANDSCAPE AREA A

Real Estate and Infrastructure

www.capitaproperty.co.uk

RIVER FOSS FLOOD STORAGE AREA

D5 D5

11/02/2020

Public

1:1000

Project No. C5092480

Flaxton

